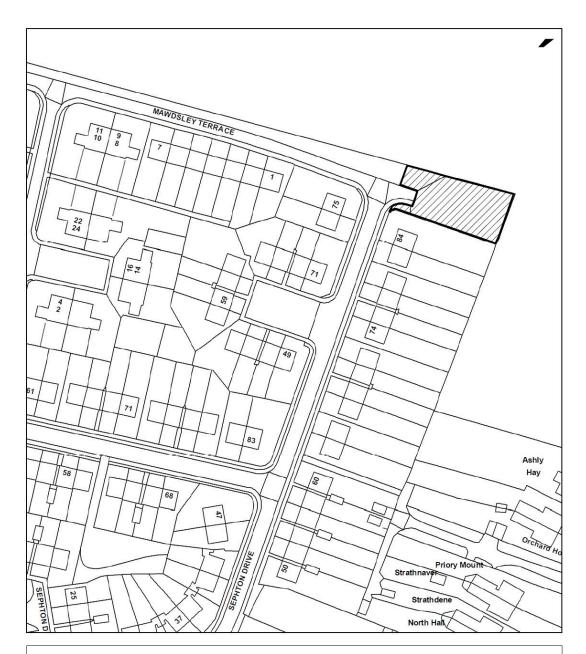
APPENDIX B

Location Plans for Category 1 sites



West Lancashire Borough Council

LAND ADJACENT TO 84 SEPHTON DRIVE, ORMSKIRK L39 1PW DEEDS C32, C56 & HR113 LA954551 Area edged red 703 sqm

01/10/2013

Crown Copyright. All Rights Reserved. Licence No. 100024309.

Scale 1:1,000



West Lancashire Borough Council

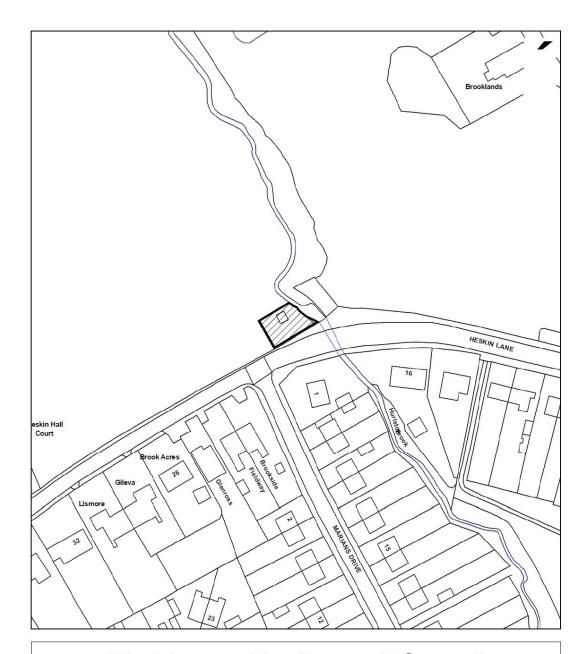
SC 18.2

LANDSCAPING AD TO 72 HIGHFIELD ROAD, ORMSKIRK DEEDS C120 & C121 LAN105446 Area edged red 430 sqm

Scale 1:1,000

01/10/2013

Crown Copyright. All Rights Reserved. Licence No. 100024309.



West Lancashire Borough Council

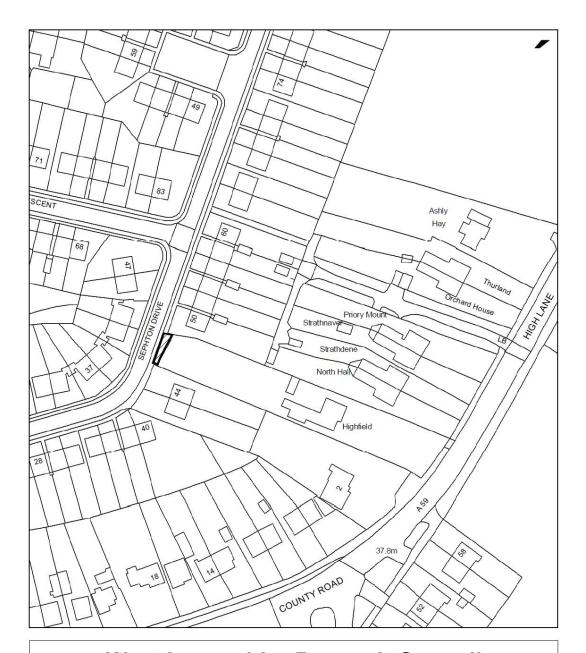
SC 20.3

PUMPING STATION AT HESKIN LANE, ORMSKIRK DEEDS C14 & C529 LAN114491 Area edged red 193 sqm

Scale 1:1,000

03/10/2013

Crown Copyright. All Rights Reserved. Licence No. 100024309.



West Lancashire Borough Council

LAND AD TO 50 SEPHTON DRIVE, ORMSKIRK L39 1PW
DEEDS C34 & HR113 LA954551
Area coloured pink 36 sqm

Crown Copyright. All Rights Reserved. Licence No. 100024309.

Crown Copyright. Scale 1:1,000